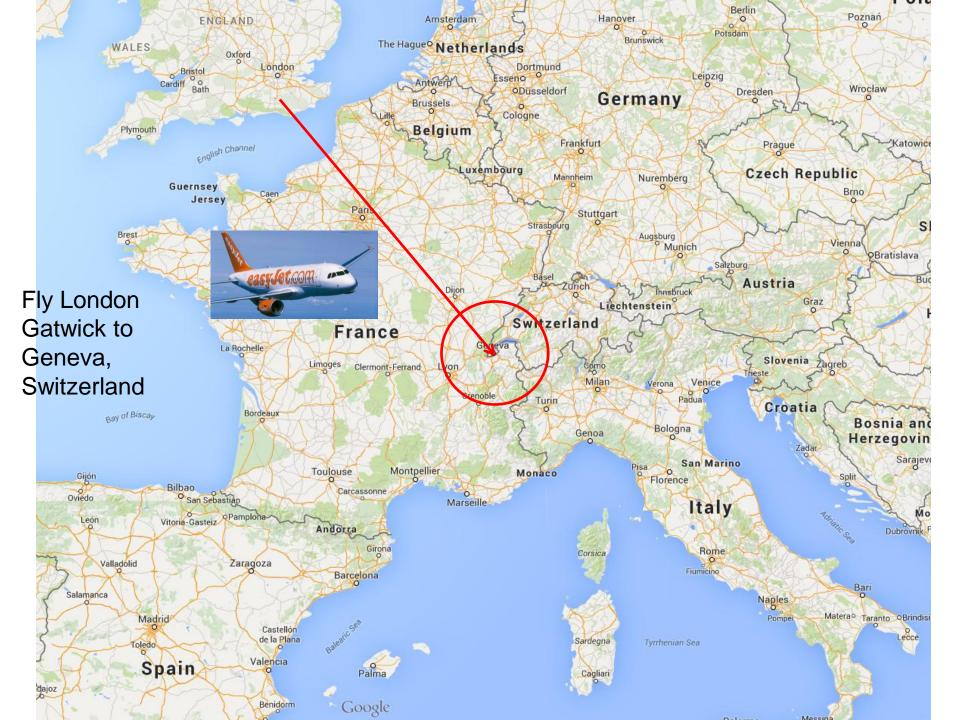
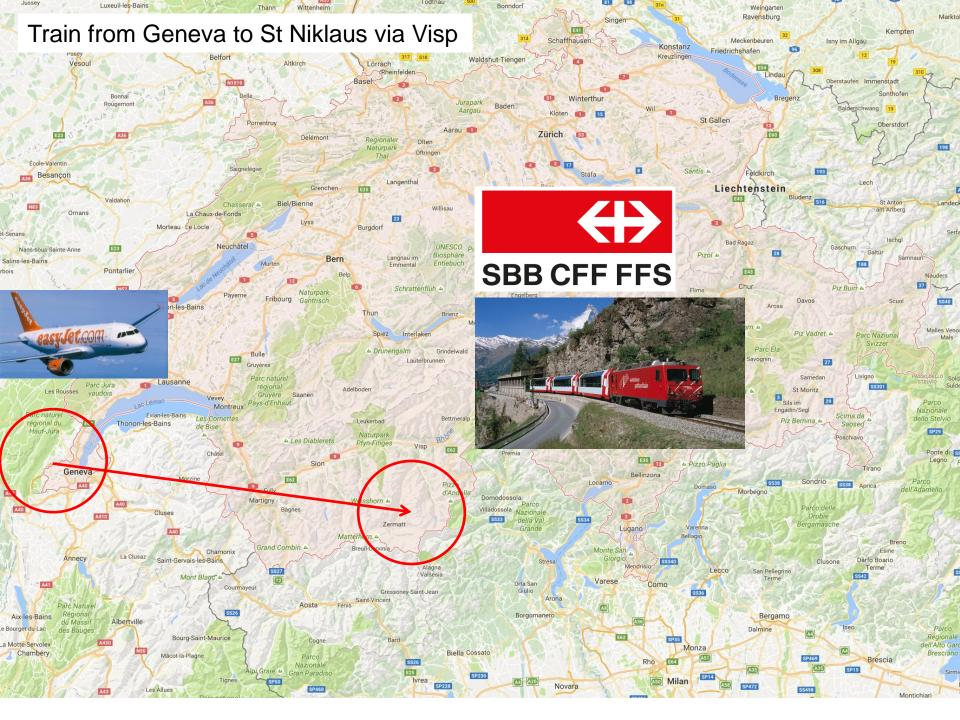
## Monte Rosa Climb

Andy French. 20-27th August 2016















**Sat 20<sup>th</sup> August 2016.** Fly Gatwick to Geneva. Train Geneva to St Niklaus via Visp

**Sun.** Taxi to Zermatt. Cable car to Klein Matterhorn (3883m). Climb Breithorn (4164m). Descend to Gandegg hut (3029m)

**Mon.** Cable car to Klein Matterhorn. Transfer glacier south of Breithorn. Climb Pollux (4092m). Descend to Ayas Hut (3420m).

**Tues.** 4am start. Attempted climb of Castor (4228m). Retreated 300m from summit due to steep ice. Return to Zermatt (1608m).

**Weds.** Gornergrat railway to Rotenboden. Hike to Monte Rosa hut (2883m).

**Thurs.** 1.20am start. Climb of Zumsteinspitze (4563m). Return to Monte Rosa hut by 2.30pm.

Fri. Return to Zermatt from Monte Rosa hut.

**Sat 27<sup>th</sup> August 2016.** Train Zermatt to Geneva. Fly to Gatwick then train to Winchester.



http://www.matterhornparadise.ch/en/summer/hiking







Glacier between Klein Matterhorn ski station (3883m) and Breithorn (4164m)

Summit of the Breithorn






Breithorn ridge panorama viewed from the summit







Monte Rosa, Liskamm, Breithorn and Klein Matterhorn from Gandegg hut

## Alpenglow on Monte Rosa Dufourspitze (4634m) Nordend (4609m) Zumsteinspitze (4563m)











Summit ridge of Pollux. *Madonna and Child* statue marks the conclusion of several hundred metres of scrambling and rock climbing!



## Three climbing pitches on Pollux, facilitated by fixed chains





Breithorn ridge viewed from the slopes of Castor







Breithorn ridge, Liskamm, Pollux and Castor










Sublime mountain panorama from Rotboden station on the Gornergrat railway from Zermatt





On the trail to the Monte Rosa hut from Rotboden









## Monte Rosa hut (2883m) and Liskamm (4527m)







Amazing shadows as the sun sets directly beneath the peak of the Matterhorn



Gretzgletcher at dawn, following a night navigation of its labyrinthine crevasse field! Sunrise illumination of the Breithorn.










Summit of Zumsteinspitze (4563m). Italy lies beneath the cloud inversion.





Panorama from the summit of Zumsteinspitze (4563m)























## Farewell to the Gorner glacier, Liskamm, Castor and Pollux









